
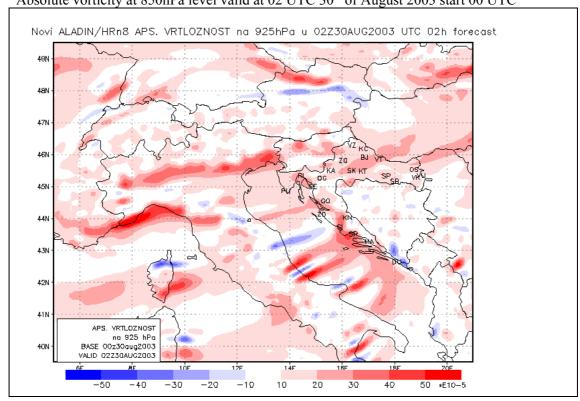
30 August 2003 morning case Frontal thunderstorm, with hail and tornado. Position of tornado was 45°25′,17°10′.

IR satellite image for 0230 UTC

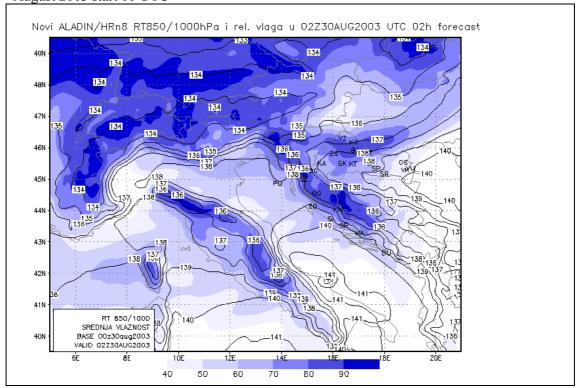


Model version: AL25T1_op2.

Absolute vorticity at 850hPa level valid at 02 UTC 30th of August 2003 start 00 UTC



Relative topography 850/1000hPa and mean relative humidity in layer valid at $02~UTC~30^{th}$ of August 2003 start 00~UTC



10 m wind valid at 20 UTC 04th of July 2003 start 00 UTC

